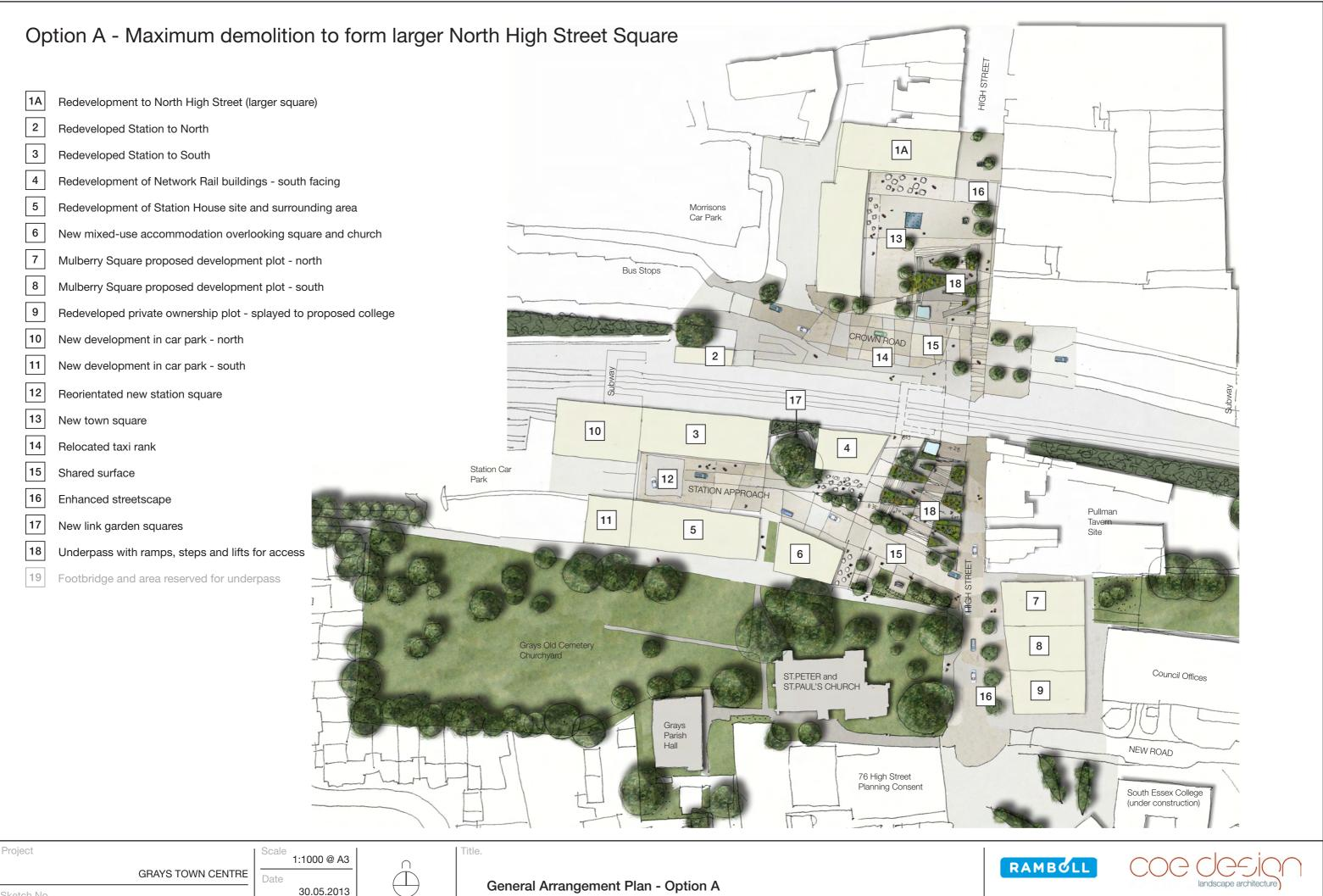
	E de la de	vs Stops 0 0 0 0 0 0 0 0 0 0 0 0 0
	Grays Old Cemetery Churchyard	
1		Grays Parish Hall
3		76 High Street Planning Consent
4		
5		The G Surge
6) (7)		15
() (8)		
9		
(1)		
(12)		
13		Ref. 1
14		Mess street
(15)		Me
16		
17	Mixed use Pullman Site redevelopment with plaza	
18	18 76 High Street approved application	
(19)	19 New link garden squares between station and church	
Ō		
21	21 Notional subway footprint	
Project	ect Scale Title.	

	GRAYS TOWN CENTRE	1:1250 @ A3	Martula O., Olastala Dian	
Sketch No		25.03.2013	Module 3 - Sketch Plan	FOR INFORMATION
	178-SK 023	Drawn RG/JdB		



Beach Studio 5A St Thomas Street, Weymouth Dorset, DT4 EW T. (+44) 01305 770666 F. (+44) 01305 780022 E. design@coe-design.co.uk

## Option A - Maximum demolition to form larger North High Street Square



Drawn

JdB/JC

Sketch No

## Option B - Alternative with minimum demolition to form smaller North High Street Square

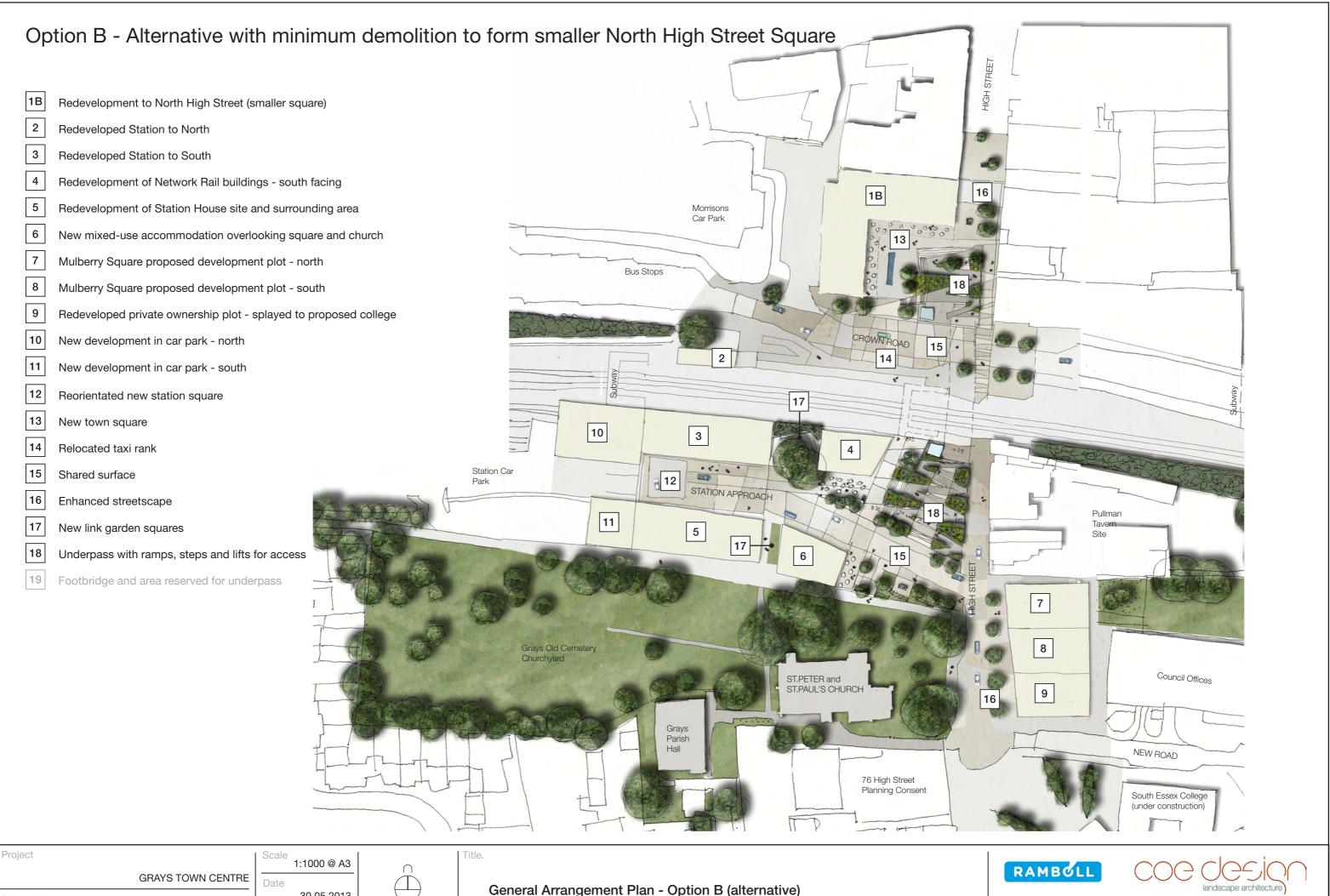
30.05.2013

JdB/JC

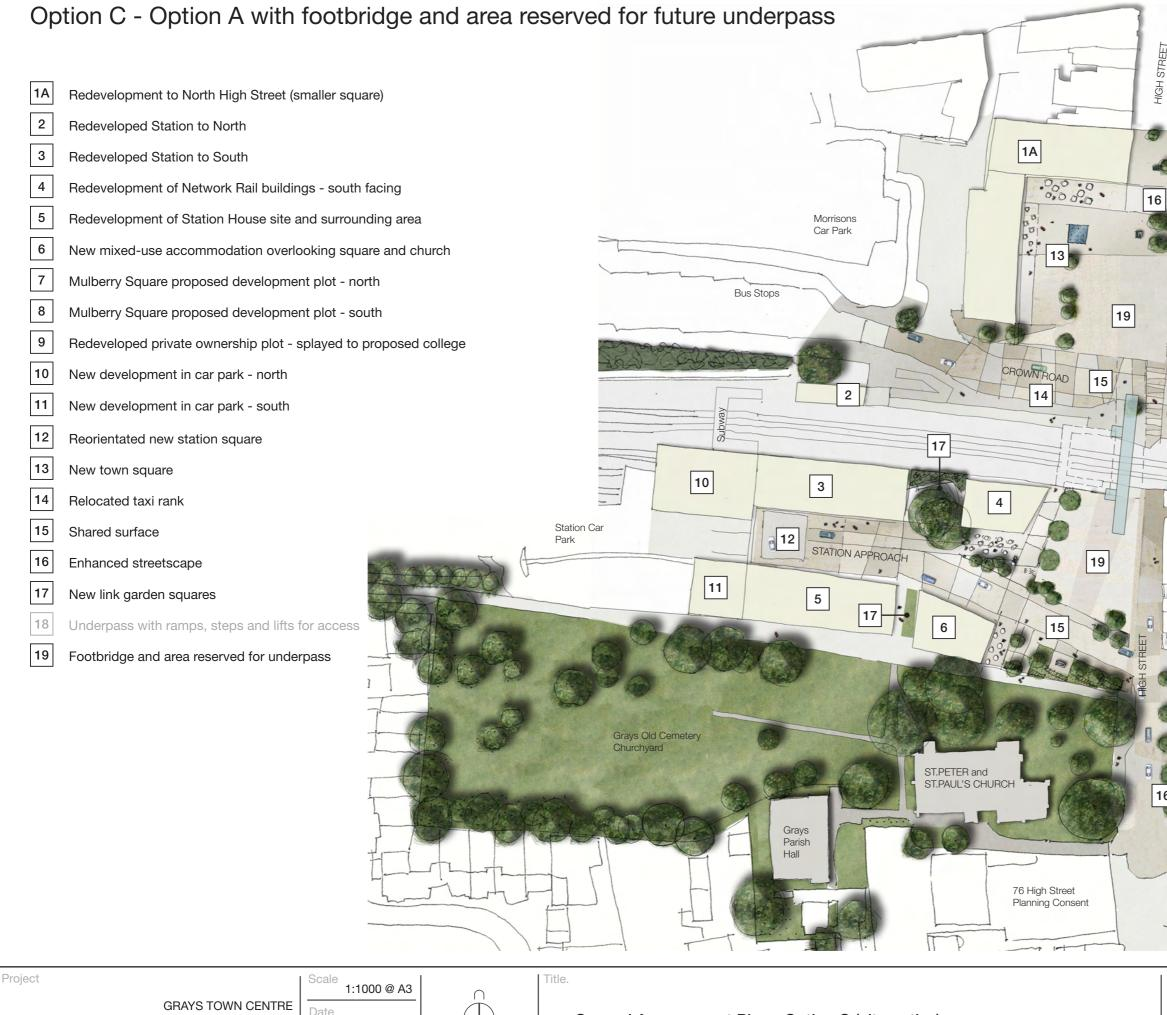
Drawn

178-MOD3-SK-007\_00

Sketch No



## Option C - Option A with footbridge and area reserved for future underpass



30.05.2013	30.05.2013	General Arrangement Plan - Option C (alternative
------------	------------	--

Sketch No

178-MOD3-SK-008\_00

Drawn

JdB/JC

